#### **Intersection Vehicle Traffic Count Data**



Major Road: LARCHWOOD DR

Minor Road: BLAIR AVE

Municipality: District of Saanich

File Name: Larchwood Dr and Blair Ave - March 2024

 Location #:
 TIN000486

 Count ID:
 2024025

 Date:
 March 7, 20

Date: March 7, 2024

Day-of-week: Thursday

Intersection Type: 4-leg Signalized: No

Weather: Partly Sunny, 6°

Vehicle Classification: Car, Trucks, Pedestrian, Bikes

Time of Day	Start	End	Duration
AM	7:30	9:30	2:00
MD	-	ı	-
PM	14:00	18:00	4:00
Total	7:30	18:00	6:00

**Notes** 

**Comments** 

Thu Mar 7, 2024 Full Length (7:30 AM-9:30 AM, 2 PM-6 PM) All Classes (Motorcycles, Lights, Single-Unit Trucks, Articulated Trucks, Buses, Pedestrians, Bicycles on Road, Bicycles on Crosswalk)

All Movements

ID: 1165196, Location: 48.472847, -123.32515,

Site Code: TIN000486



# **McElhanney**

Provided by: McElhanney Kamloops 970 McMaster Way, 310, Kamloops, BC, V2C 6K2, CA

Leg	Blair A	ve					Side	wall	k Or	ıly			Larchw	ood Dr					Larc	hwood	Dr				
Direction	Eastbou	ınd					Wes	tbou	ınd				Northbo	ound					Sout	thbound	i				
Time	L	T	R	U	Арр	Ped*	L	T	R	U	App	Ped*	L	T	R	U	App	Ped*	L	T	R	U	App	Ped*	Int
2024-03-07 7:30AM	3	0	1	0	4	0	0	0	0	0	0	3	1	6	0	0	7	0	0	12	8	0	20	0	31
7:45AM	7	0	3	0	10	0	0	0	0	0	0	11	2	7	0	0	9	4	0	11	7	0	18	0	37
Hourly Total	10	0	4	0	14	0	0	0	0	0	0	14	3	13	0	0	16	4	0	23	15	0	38	0	68
8:00AM	7	0	7	0	14	1	0	0	0	0	0	14	3	6	0	0	9	7	0	27	10	0	37	0	60
8:15AM	20	0	19	0	39	1	0	0	0	0	0	17	4	17	0	0	21	7	0	41	10	0	51	1	111
8:30AM	6	0	9	0	15	2	0	0	0	0	0	9	6	19	0	0	25	3	0	39	15	0	54	2	94
8:45AM	5	0	5	0	10	0	0	0	0	0	0	6	5	3	0	0	8	1	0	20	9	0	29	1	47
Hourly Total	38	0	40	0	78	4	0	0	0	0	0	46	18	45	0	0	63	18	0	127	44	0	171	4	312
9:00AM	4	0	6	0	10	1	0	0	0	0	0	5	0	12	0	0	12	1	0	16	6	0	22	0	44
9:15AM	6	0	6	0	12	1	0	0	0	0	0	7	6	4	0	0	10	4	0	10	7	0	17	1	39
Hourly Total	10	0	12	0	22	2	0	0	0	0	0	12	6	16	0	0	22	5	0	26	13	0	39	1	83
2:00PM	3	0	9	1	13	2	0	0	0	0	0	8	4	5	0	0	9	5	0	13	1	0	14	0	36
2:15PM	7	0	8	0	15	2	0	0	0	0	0	12	6	9	0	0	15	4	0	14	3	0	17	0	47
2:30PM	8	0	5	0	13	0	0	0	0	0	0	9	2	6	0	0	8	5	0	13	5	0	18	0	39
2:45PM	18	0	6	0	24	0	0	0	0	0	0	9	5	13	0	0	18	9	0	21	12	0	33	0	75
Hourly Total	36	0	28	1	65	4	0	0	0	0	0	38	17	33	0	0	50	23	0	61	21		82	0	197
3:00PM	13	0	10	0	23	0	0	0	0	0	0	23	5	11	0	0	16	8	0	26	9	0	35	0	74
3:15PM	12	0	10	0	22	1	0	0	0	0	0	14	1	10	0	0	11	2	0	23	11	0	34	3	67
3:30PM	11	0	10	0	21	2	0	0	0	0	0	12	4	21	0	0	25	0	0	21	7	0	28	0	74
3:45PM	11	0	13	0	24	1	0	0	0	0	0	16	2	14	0	0	16	6	0	19	5	0	24	0	64
Hourly Total	47	0	43	0	90	4	0	0	0	0	0	65	12	56	0	0	68	16	0	89	32	0	121	3	279
4:00PM	15	0	7	0	22	2	0	0	0	0	0	8	4	12	0	0	16	4	0	17	9	0	26	2	64
4:15PM	9	0	9	0	18	0	0	0	0	0	0	11	4	19	0	0	23	4	0	13	6	0	19	1	60
4:30PM	12	0	10	0	22	3	0	0	0	0	0	13	3	16	0	0	19	5	0	17	6	0	23	2	64
4:45PM	9	0	8	0	17	1	0	0	0	0	0	9	4	24	0	0	28	2	0	21	8	0	29	1	74
Hourly Total	45	0	34	0	79	6	0	0	0	0	0	41	15	71	0	0	86	15	0	68	29	0	97	6	262
5:00PM	12	0	11	0	23			0		0	0	8	8	16	0	0	24					0	22	_	69
5:15PM	9	0	6	0	15	1 1	0	0	0	0	0	12	5	24	0	1	30	2	0	19 20	3 4	0	24	3	69
5:30PM	8	0	10	0	18		0	0	0	0	0	13	7	12	0	0	19	5	0	23	10	0	33	_	70
5:45PM	11	0	11	0	22	0	0	0	0	0	0	7	2	17	0	0	19	6	0	22	6	0	28	0	69
		0	38	0	78	6		0	0	0	0	40	22	69	0	1	92	15	0	84		0	107	4	277
Hourly Total							0																		
Total	226	0	199	1	426	26	0	0	0	0	0	256	93	303	0	1	397	96	0	478	177	0	655	18	1478
% Approach					-	-		0% (			-	-	23.4%				-	-	_		27.0% (		-	-	-
% Total						-		0% (				-		20.5%				-	_		12.0% (			-	-
Motorcycles		0	6	0	7	-	0	0	0		0	-	2 20/	0	0	0	2	-	0	2		0	3	-	12
% Motorcycles					1.6%	-	_	0% (			-	-	2.2%	0%			0.5%	-	_		0.6% (			-	0.8%
Lights	194	0	177	1	372	-	0	0	0		0	-	82		0	1	324		0	397	163	0	560	-	1256
% Lights	_					-		0% (			-	-	88.2%					-	_		92.1% (			-	85.0%
Single-Unit Trucks		0	1	0	4	-		0			0	-	2	1	0	0	3	-	0	2		0	4	-	11
% Single-Unit Trucks	1.3% (			0%	0.9%	-		0% (				-	2.2%	0.3%			0.8%		_		1.1% (			-	0.7%
Articulated Trucks		0	0	0	0	-		0			0	-	0		0	0	0	-	0	0		0	0	-	0
% Articulated Trucks	0% (		0%	0%	0%	-		0% (				-	0%	0%		0%	0%	-	0%	0%	0% (		0%	-	0%
Buses	18		1	0	19	-		0			0	-	0		0	0	1	-	0	4		0	5	-	25
% Buses	8.0% (					-		0% (				-	0%	0.3%			0.3%		_		0.6% (			-	1.7%
Bicycles on Road	10		14	0	24	-		0			0	-	7	60		0	67		0	73	10		83	-	174
% Bicycles on Road	4.4% (			0%	5.6%	-	_	0% (			_	-	7.5%	19.8%			16.9%	-	0%	15.3%	5.6% (			_	11.8%
Pedestrians		-	-	-	-	25	-	-			-	240	-	-	-	-	-	96	-	-	-	-	-	18	
% Pedestrians	-	-	-	-	- !	96.2%	-	-	-	-	-	93.8%	-	-	-	-	-	100%	-	-	-	-	- 1	00%	-
Bicycles on Crosswalk	-	-	-	-	-	1	-	-	-	-	-	16	-	-	-	-	-	0	-	-	-	-	-	0	
% Bicycles on Crosswalk	-	-	-	-	-	3.8%	-	-	-	-	-	6.3%	-	-	-	-	-	0%	-	-	-	-	-	0%	-

\*Pedestrians and Bicycles on Crosswalk. L: Left, R: Right, T: Thru, U: U-Turn

Thu Mar 7, 2024 Full Length (7:30 AM-9:30 AM, 2 PM-6 PM) All Classes (Motorcycles, Lights, Single-Unit Trucks, Articulated Trucks, Buses, Pedestrians, Bicycles on Road, Bicycles on Crosswalk)

All Movements

ID: 1165196, Location: 48.472847, -123.32515, Site

Code: TIN000486

Total: 697 26 Out: 271

In: 426

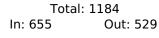
[W] Blair Ave

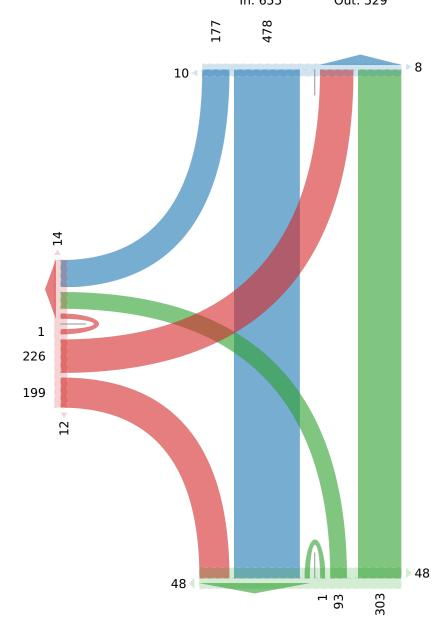


# McElhanney

Provided by: McElhanney Kamloops 970 McMaster Way, 310, Kamloops, BC, V2C 6K2, CA

### [N] Larchwood Dr









[E] Sidewalk Only

Thu Mar 7, 2024

AM Peak (8 AM - 9 AM) - Overall Peak Hour All Classes (Motorcycles, Lights, Single-Unit Trucks, Articulated Trucks, Buses, Pedestrians, Bicycles on Road, Bicycles on Crosswalk)

All Movements

ID: 1165196, Location: 48.472847, -123.32515,

Site Code: TIN000486



### McElhanney

Provided by: McElhanney Kamloops 970 McMaster Way, 310, Kamloops, BC, V2C 6K2, CA

Leg	Blair A	ve	ve Sidewalk Only Larchwood Dr Larchwood Dr																						
Direction	Eastbou	und					Wes	tbo	und				Northbo	ound					Sou	thboun	d				
Time	L	T	R	U	Арр	Ped*	L	T	R	U A	Арр	Ped*	L	T	R	U	App	Ped*	L	T	R	U	Арр	Ped*	Int
2024-03-07 8:00AM	7	0	7	0	14	1	0	0	0	0	0	14	3	6	0	0	9	7	0	27	10	0	37	0	60
8:15AM	20	0	19	0	39	1	0	0	0	0	0	17	4	17	0	0	21	7	0	41	10	0	51	1	111
8:30AM	6	0	9	0	15	2	0	0	0	0	0	9	6	19	0	0	25	3	0	39	15	0	54	2	94
8:45AM	5	0	5	0	10	0	0	0	0	0	0	6	5	3	0	0	8	1	0	20	9	0	29	1	47
Total	38	0	40	0	78	4	0	0	0	0	0	46	18	45	0	0	63	18	0	127	44	0	171	4	312
% Approach	48.7%	0% 5	51.3%	0%	-	-	0% (	0%	0%	0%	-	-	28.6%	71.4%	0%	0%	-	-	0%	74.3%	25.7%	0%	-	-	-
% Total	12.2%	0% 1	2.8%	0%	25.0%	-	0% (	0%	0%	0%	0%	-	5.8%	14.4%	0%	0%	20.2%	-	0%	40.7%	14.1%	0%	54.8%	-	-
PHF	0.515	-	0.472	-	0.493	-	-	-	-	-	-	-	0.750	0.592	-	-	0.630	-	-	0.750	0.733	-	0.760	-	0.695
Motorcycles	1	0	0	0	1	-	0	0	0	0	0	-	0	0	0	0	0	-	0	0	0	0	0	-	1
% Motorcycles	2.6%	0%	0%	0%	1.3%	-	0% (	0%	0%	0%	-	-	0%	0%	0%	0%	0%	-	0%	0%	0%	0%	0%	-	0.3%
Lights	31	0	34	0	65	-	0	0	0	0	0	-	17	44	0	0	61	-	0	102	44	0	146	-	272
% Lights	81.6%	0% 8	35.0%	0%	83.3%	-	0% (	0%	0%	0%	-	-	94.4%	97.8%	0%	0%	96.8%	-	0%	80.3%	100%	0%	85.4%	-	87.2%
Single-Unit Trucks	0	0	0	0	0	-	0	0	0	0	0	-	1	0	0	0	1	-	0	0	0	0	0	-	1
% Single-Unit Trucks	0%	0%	0%	0%	0%	-	0% (	0%	0%	0%	-	-	5.6%	0%	0%	0%	1.6%	-	0%	0%	0%	0%	0%	-	0.3%
Articulated Trucks	0	0	0	0	0	-	0	0	0	0	0	-	0	0	0	0	0	-	0	0	0	0	0	-	0
% Articulated Trucks	0%	0%	0%	0%	0%	-	0% (	0%	0%	0%	-	-	0%	0%	0%	0%	0%	-	0%	0%	0%	0%	0%	-	0%
Buses	3	0	0	0	3	-	0	0	0	0	0	-	0	1	0	0	1	-	0	0	0	0	0	-	4
% Buses	7.9%	0%	0%	0%	3.8%	-	0% (	0%	0%	0%	-	-	0%	2.2%	0%	0%	1.6%	-	0%	0%	0%	0%	0%	-	1.3%
Bicycles on Road	3	0	6	0	9	-	0	0	0	0	0	-	0	0	0	0	0	-	0	25	0	0	25	-	34
% Bicycles on Road	7.9%	0% 1	15.0%	0%	11.5%	-	0% (	0%	0%	0%	-	-	0%	0%	0%	0%	0%	-	0%	19.7%	0%	0%	14.6%	-	10.9%
Pedestrians	-	-	-	-	-	4	-	-	-	-	-	43	-	-	-	-	-	18	-	-	-	-	-	4	
% Pedestrians	-	-	-	-	- 1	100%	-	-	-	-	- 1	93.5%	-	-	-	-	-	100%	-	-	-	-	-	100%	-
Bicycles on Crosswalk	-	-	-	-	-	0	-	-	-	-	-	3	-	-	-	-	-	0	-	-	-	-	-	0	
% Bicycles on Crosswalk	-	-	-	-	-	0%	-	-	-	-	-	6.5%	-	-	-	-	-	0%	-	-	-	-		0%	-

<sup>\*</sup>Pedestrians and Bicycles on Crosswalk. L: Left, R: Right, T: Thru, U: U-Turn

Thu Mar 7, 2024 AM Peak (8 AM - 9 AM) - Overall Peak Hour All Classes (Motorcycles, Lights, Single-Unit Trucks, Articulated Trucks, Buses, Pedestrians, Bicycles on Road, Bicycles on Crosswalk)

All Movements ID: 1165196, Location: 48.472847, -123.32515, Site

Code: TIN000486

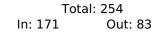
[W] Blair Ave

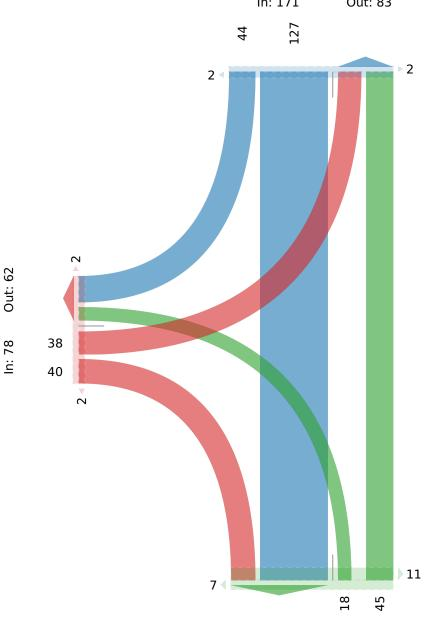


# McElhanney

Provided by: McElhanney Kamloops 970 McMaster Way, 310, Kamloops, BC, V2C 6K2, CA

### [N] Larchwood Dr









[E] Sidewalk Only

Thu Mar 7, 2024 PM Peak (2:45 PM - 3:45 PM) All Classes (Motorcycles, Lights, Single-Unit Trucks, Articulated Trucks, Buses, Pedestrians, Bicycles on Road, Bicycles on Crosswalk) All Movements

ID: 1165196, Location: 48.472847, -123.32515,

Site Code: TIN000486



# **McElhanney**

Provided by: McElhanney Kamloops 970 McMaster Way, 310, Kamloops, BC, V2C 6K2, CA

Leg	Blair A	ve					Side	wa	lk O	nly			Larchw	ood Dr					Lar	chwood	Dr				
Direction	Eastbou	und					Wes	tbo	und				Northbo	ound					Sou	thbound	i				
Time	L	Т	R	U	Арр	Ped*	L	T	R	U A	App	Ped*	L	Т	R	U	App	Ped*	L	T	R	U	App	Ped*	Int
2024-03-07 2:45PM	18	0	6	0	24	0	0	0	0	0	0	9	5	13	0	0	18	9	0	21	12	0	33	0	75
3:00PM	13	0	10	0	23	0	0	0	0	0	0	23	5	11	0	0	16	8	0	26	9	0	35	0	74
3:15PM	12	0	10	0	22	1	0	0	0	0	0	14	1	10	0	0	11	2	0	23	11	0	34	3	67
3:30PM	11	0	10	0	21	2	0	0	0	0	0	12	4	21	0	0	25	0	0	21	7	0	28	0	74
Total	54	0	36	0	90	3	0	0	0	0	0	58	15	55	0	0	70	19	0	91	39	0	130	3	290
% Approach	60.0%	0% -	40.0%	0%	-	-	0%	0%	0%	0%	-	-	21.4%	78.6%	0%	0%	-	-	0%	70.0%	30.0%	0%	-	-	-
% Total	18.6%	0%	12.4%	0%:	31.0%	-	0%	0%	0%	0%	0%	-	5.2%	19.0%	0%	0% 2	24.1%	-	0%	31.4%	13.4%	0%	44.8%	-	-
PHF	0.765	-	0.875	-	0.946	-	-	-	-	-	-	-	0.750	0.703	-	-	0.750	-	-	0.909	0.841	-	0.914	-	0.957
Motorcycles	0	0	0	0	0	-	0	0	0	0	0	-	0	0	0	0	0	-	0	0	0	0	0	-	0
% Motorcycles	0%	0%	0%	0%	0%	-	0%	0%	0%	0%	-	-	0%	0%	0%	0%	0%	-	0%	0%	0%	0%	0%	-	0%
Lights	49	0	34	0	83	-	0	0	0	0	0	-	14	45	0	0	59	-	0	79	37	0	116	-	258
% Lights	90.7%	0% 9	94.4%	0% 9	92.2%	-	0%	0%	0%	0%	-	-	93.3%	81.8%	0%	0% 8	84.3%	-	0%	86.8%	94.9%	0%	89.2%	-	89.0%
Single-Unit Trucks	0	0	0	0	0	-	0	0	0	0	0	-	1	0	0	0	1	-	0	0	0	0	0	-	1
% Single-Unit Trucks	0%	0%	0%	0%	0%	-	0%	0%	0%	0%	-	-	6.7%	0%	0%	0%	1.4%	-	0%	0%	0%	0%	0%	-	0.3%
Articulated Trucks	0	0	0	0	0	-	0	0	0	0	0	-	0	0	0	0	0	-	0	0	0	0	0	-	0
% Articulated Trucks	0%	0%	0%	0%	0%	-	0%	0%	0%	0%	-	-	0%	0%	0%	0%	0%	-	0%	0%	0%	0%	0%	-	0%
Buses	3	0	1	0	4	-	0	0	0	0	0	-	0	0	0	0	0	-	0	1	0	0	1	-	5
% Buses	5.6%	0%	2.8%	0%	4.4%	-	0%	0%	0%	0%	-	-	0%	0%	0%	0%	0%	-	0%	1.1%	0%	0%	0.8%	-	1.7%
Bicycles on Road	2	0	1	0	3	-	0	0	0	0	0	-	0	10	0	0	10	-	0	11	2	0	13	-	26
% Bicycles on Road	3.7%	0%	2.8%	0%	3.3%	-	0%	0%	0%	0%	-	-	0%	18.2%	0%	0%	14.3%	-	0%	12.1%	5.1%	0%	10.0%	-	9.0%
Pedestrians	-	-	-	-	-	3		_	-	-	-	55	-	-	-	-	-	19	-	-	-	-	-	3	
% Pedestrians	-	-	-	-	- 1	100%		_	-	-	-	94.8%	-	-	-	-	-	100%		-	-	-	-	100%	-
Bicycles on Crosswalk	-	-	-	-	-	0	-	-	-	-	-	3	-	-	-	-	-	0	-	-	-	-	-	0	
% Bicycles on Crosswalk	-	-	-	-	-	0%	-	-	-	-	-	5.2%	-	-	-	-	-	0%	-	-	-	-	-	0%	-

<sup>\*</sup>Pedestrians and Bicycles on Crosswalk. L: Left, R: Right, T: Thru, U: U-Turn

Thu Mar 7, 2024
PM Peak (2:45 PM - 3:45 PM)
All Classes (Motorcycles, Lights, Single-Unit Trucks, Articulated Trucks, Buses, Pedestrians, Bicycles on Road, Bicycles on Crosswalk)
All Movements

Dr. 1165106, Location, 48, 472947, 123, 23515

ID: 1165196, Location: 48.472847, -123.32515, Site

Code: TIN000486

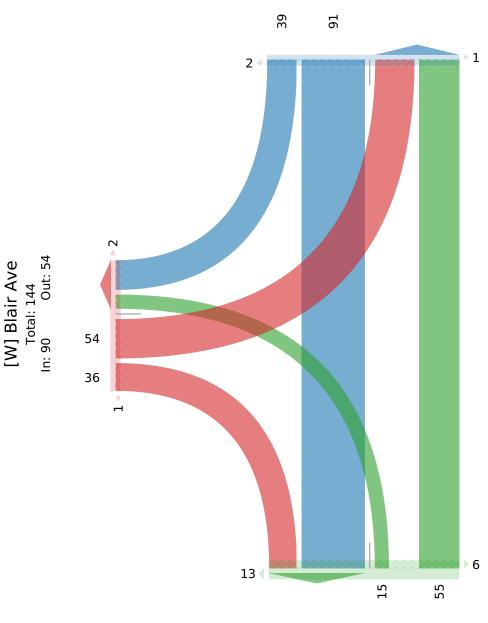


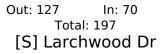
# McElhanney

Provided by: McElhanney Kamloops 970 McMaster Way, 310, Kamloops, BC, V2C 6K2, CA

### [N] Larchwood Dr

Total: 239 In: 130 Out: 109







[E] Sidewalk Only